### THERMOHALINE CIRCULATION

J. R. Toggweiler, NOAA, Princeton, NJ, USA R. M. Key, Princeton University, Princeton, NJ, USA

Copyright © 2001 Academic Press doi:10.1006/rwos.2001.0111

#### Introduction

The circulation of the ocean is usually divided into two parts, a wind-driven circulation that dominates in the upper few hundred meters, and a densitydriven circulation that dominates below. The latter is called the 'thermohaline' circulation because of the role of heating, cooling, freshening, and salinification in producing regional density differences within the ocean. The thermohaline circulation, for the most part, is an 'overturning' circulation in which warm water flows poleward near the surface and is subsequently converted into cold, dense water that sinks and flows equatorward in the interior. Radiocarbon measurements show that the thermohaline circulation turns over all the deep water in the ocean every 600 years or so.

The most spectacular features of the thermohaline circulation are seen in the sinking phase, in the formation of new deep water in the North Atlantic and the Southern Ocean. Large volumes of cold polar water can be readily observed spilling over sills, mixing violently with warmer ambient water, and otherwise descending to abyssal depths. The main features of the upwelling phase are less obvious. Most of the gaps in our knowledge about the thermohaline circulation are due to uncertainty about where the upwelling occurs and how upwelled deep water returns to the areas of deep-water formation. The main new development in studies of the thermohaline circulation is the role of Drake Passage and the Antarctic Circumpolar Current (ACC) in the upwelling phase.

The thermohaline circulation is an important factor in the Earth's climate because it transports roughly  $10^{15}$  W of heat poleward into high latitudes, about one quarter of the total heat transport of the ocean/atmosphere circulation system. The upwelling branch of the thermohaline circulation is important for the ocean's biota as it brings nutrient-rich deep water up to the surface. The thermohaline circulation is thought to be vulnerable to the warming and freshening of the Earth's polar regions associated with global warming.

#### The Cooling Phase – Deep-Water Formation

The most vigorous thermohaline circulation in the ocean today is in the Atlantic Ocean where the overturning is often likened to a giant conveyor belt. The upper part of the Atlantic thermohaline circulation carries warm, upper ocean water through the tropics and subtropics toward the north while the deep part carries cold, dense polar water southward through the Atlantic, around the tip of Africa, and into the ocean beyond. The Atlantic thermohaline circulation converts roughly  $15 \times 10^6 \text{ m}^3 \text{ s}^{-1}$  of upper ocean water into deep water. (Oceanographers designate a flow rate of  $1 \times 10^6 \text{ m}^3 \text{ s}^{-1}$  to be 1 Sverdrup, or Sv. All the world's rivers combined deliver about 1 Sv of fresh water to the ocean.) Most of the 15 Sv flow of the upper part of the Atlantic thermohaline circulation passes through the Florida Straits and up the east coast of North America as part of the Gulf Stream. It then cuts eastward across the Atlantic and continues northward along the coast of Europe. The warm water flowing northward in the northern North Atlantic gives up roughly 50 W of heat per square meter to the atmosphere as it cools. This heat flux is comparable to the solar energy reaching the lowest layers of the atmosphere during the winter months and is a significant factor in the climate of Northern Europe.

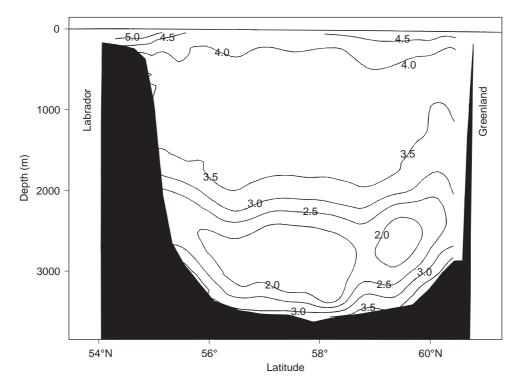
As the upper part of the Atlantic thermohaline circulation moves northward through the tropical and subtropical North Atlantic it spans a depth range from the surface down to  $\sim 800 \,\mathrm{m}$  and has a mean temperature of some 15-20°C. During its transit through the tropics and subtropics the flow becomes saltier due to the excess of evaporation over precipitation in this region. It also becomes warmer and saltier by mixing with the salty outflow from the Mediterranean Sea. By the time the flow has crossed the 50°N parallel into the subpolar North Atlantic it has cooled to an average temperature of 11.5°C. Roughly half of the water carried northward by the thermohaline circulation flows into the Norwegian Sea between Iceland and Norway. Part of the conveyor flow extends into the Arctic Ocean.

The final stages of the cooling process make the salty North Atlantic water dense enough to sink. Sinking is known to occur in three main places. The densest sinking water in the North Atlantic is formed in the Barents Sea north of Norway where salty water from the Norwegian Current is exposed to the atmosphere on the shallow ice-free Barents shelf. Roughly 2 Sv of water from the Norwegian Current crosses the shelf and sinks into the Arctic basin after being cooled down to 0°C. This water eventually flows out of the Arctic along the coast of Greenland at a depth of 600–1000m. The volume of this flow is increased by additional sinking and open-ocean convection in the Greenland Sea north of Iceland. A mixture of these two water masses flows into the North Atlantic over the sills between Greenland, Iceland, and Scotland.

As  $0^{\circ}$ C water from the Arctic and Greenland Seas passes into the North Atlantic it mixes with  $6^{\circ}$ C water beyond the sills and descends the Greenland continental slope down to a depth of 3000 m. It flows southward around the southern tip of Greenland into the Labrador Sea as part of a deep boundary current that follows the perimeter of the subpolar North Atlantic. A slightly warmer deepwater type is formed by open-ocean convection within the Labrador Sea. The deep-water formed in the Labrador Sea increases the volume flow of the boundary current that exits the subpolar North Atlantic beyond the eastern tip of Newfoundland.

Newly formed water masses are easy to track by their distinct temperature and salinity signatures, high oxygen, and tracer concentrations. The southward flow of North Atlantic Deep Water (NADW) is a prime example. NADW is identified as a water mass with a narrow spread of temperatures and salinities between  $2.0^{\circ}$  and  $3.5^{\circ}C$  and 34.9 and 35.0 PSU. NADW quickly ventilates the Atlantic Ocean. Figure 1 shows an oceanographic section between the southern tip of Greenland and the coast of Labrador showing recent ventilation by chlorofluorocarbon 11 (CFC 11, or Freon 11, a man-made trace gas used in refrigeration). High CFC water with concentrations in excess of 3.0 units tags the overflow water from Denmark Strait that flows around the tip of Greenland along the sloping bottom into the Labrador Sea. Deep water with a slightly lower CFC concentration flows out of the Labrador Sea at the same depth. High CFC water in the center of the basin (3.5-4.0 units) tags locally formed Labrador Sea water that has been ventilated by winter convection down to 2000m. There is presently no water in the North Atlantic north of 30°N that is uncontaminated with CFCs.

NADW flows southward along the coasts of North and South America until it reaches the circumpolar region south of the tip of Africa. Figure 2 shows the distribution of salinity in the western Atlantic along the path of the flow. Newly



**Figure 1** Section of CFC 11 (chlorofluorocarbon 11, or Freon 11) between the southern tip of Greenland on the right and the coast of Labrador on the left (WOCE section A1W) illustrating the recent ventilation of the deep North Atlantic by the main components of North Atlantic Deep Water. (Measurements courtesy of R. Gershey of BDR Research, collected during Hudson Cruise 95011, June 1995–July 1995.) CFC concentrations are given in units of  $10^{-15}$  moles kg<sup>-1</sup> or picomoles kg<sup>-1</sup>.

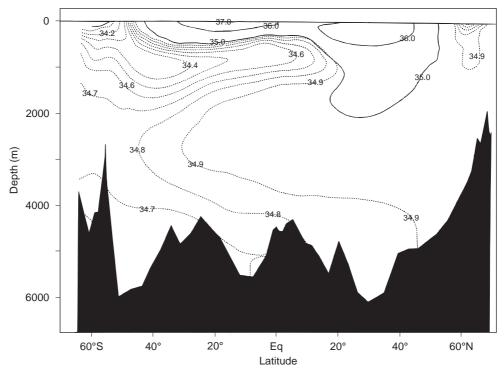


Figure 2 North-south section of salinity down the western Atlantic from Iceland to Drake Passage. The salinity distribution has been contoured every 0.1 PSU between 34.0 and 35.0 PSU to highlight North Atlantic Deep Water (34.9–35.0 PSU).

formed NADW (salinity (S) > 34.9 PSU) is easily distinguished from the relatively fresh intermediate water above (S < 34.6 PSU) and the Antarctic water below (S < 34.7 PSU). NADW exits the Atlantic south of Africa between 35° and 45°S and joins the eastward flow of the Antarctic Circumpolar Current. Traces of NADW re-enter the Atlantic Ocean through Drake Passage ( $55^\circ$ - $65^\circ$ S) with a salinity in excess of 34.7 after flowing all the way around the globe.

The other major site of deep-water formation is the coast of Antarctica. The surface waters around Antarctica, like those over most of the Arctic Ocean, are ice covered during winter and are too fresh to sink. Deep water below 500 m around Antarctica, on the other hand, is relatively warm  $(1.5^{\circ}C)$  and fairly salty (34.70-34.75 PSU). This water mass, known as Circumpolar Deep Water (CDW), penetrates onto the relatively deep continental shelves around Antarctica where it is cooled to the freezing point. Brine rejection from the formation of new sea ice maintains fairly high salinities on the shelf despite the freshening effects of precipitation and the input of glacial melt water. Supercooled shelf water is observed to flow out from under floating ice shelves where contact with glacier ice cools shelf water to temperatures that would be below the freezing point at atmospheric pressure. Very cold salty shelf water  $(-1^{\circ}C,$  34.6–34.7 PSU) is observed descending the continental slope to the bottom in the Weddell Sea. Bottom water is also observed to form in the Ross Sea and off the Adélie coast south of Australia and New Zealand.

The volume of new deep water formed on the Antarctic shelves is not very large in relation to the volume of deep water formed in the North Atlantic, perhaps 4-8 Sv in total. However, the deep water formed around Antarctica is denser and is able to sink below NADW in the south. The deep water formed around Antarctica does not readily ventilate the Southern Ocean. It is diluted many times by mixing with the weakly ventilated water offshore. Figure 3 shows CFC 11 concentrations along a transect at 140°E that begins on the Antarctic continental shelf on the left. This section was occupied at roughly the same time as the North Atlantic section in Figure 1. In contrast to Figure 1, water with > 3.0 units of CFC 11 is limited to near-surface waters and the continental shelf. A small amount of recently ventilated water (> 0.1 units) is seen descending to the bottom along the continental slope. The mass of old CFC-free water that fills the interior is Circumpolar Deep Water (CDW). The mixture of Antarctic shelf water and CDW descending the slope is Antarctic Bottom Water (AABW). AABW occupies the deepest parts of the ocean and is observed penetrating northward into the Atlantic, Indian, and Pacific Oceans through deep passages in the mid-ocean ridge system.

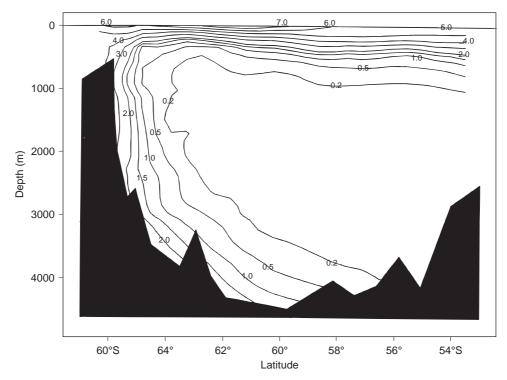
Small quantities of deep water are also observed to form in evaporative seas like Mediterranean and Red Seas. These water masses are dense owing to their high salinities. They tend to form intermediate-depth water masses in relation to the colder deep and bottom waters from the North Atlantic and Antarctica.

# The Warming Phase – Upwelling and the Return Flow

The upwelling of deep water back to the ocean's surface was thought at one time to be widely distributed over the whole ocean. This variety of upwelling was linked to turbulent mixing processes that were hypothesized to be active throughout the interior. Mixing was thought to be slowly heating the deep ocean, making the old deep water in the interior progressively less dense so that it could be displaced upward by the colder and saltier deep waters forming near the poles. Since the main areas of deep water formation are located at either end of the Atlantic, and since most of the ocean's area is found in the Indian and Pacific Oceans, it stood to reason that the warming of the return flow should be widely distributed across the Indian and Pacific oceans. Schematic diagrams often depict the closure of the thermohaline circulation as a flow of warm upper-ocean water that passes from the North Pacific through Indonesia, across the Indian Ocean, and then around the tip of Africa into the Atlantic.

Observations made over the last 30 years have failed to support the idea of broad, diffuse upwelling. Attempts to directly measure turbulent mixing rates in the interior have shown that the actual mixing rates are generally only about 10 or 20% of the amount required. There is no indication that any deep water is actually upwelling to the surface in the warm parts of the Indian and Pacific Oceans. Mixing does seem to be effective in warming the deepest part of the ocean, however. Modern circulation reconstructions show Antarctic Bottom Water flowing northward into the Indian, Pacific, and Atlantic basins at 0°C, upwelling across 3500m, and exiting back to the south at  $< 2^{\circ}$ C between 2000 and 3500 m. This indicates that the circulation and heat transport associated with mixing in the ocean is probably quite weak and is limited to the volume of ocean ventilated by AABW.

It now appears that most, if not all, the deep water sinking in the North Atlantic upwells back to the surface around Antarctica in the Southern Ocean in association with the Antarctic Circumpolar Current. The upwelling in this case seems to



**Figure 3** Section of CFC 11 extending northward from the coast of Antarctica along 140°E (WOCE section SR3) illustrating the penetration of CFCs into the Southern Ocean. (Measurements courtesy of J. Bullister of NOAA-PMEL, collected during Aurora Australis cruise AU9404, December 1994–January 1995.)

occur within the channel of open water that circles the globe in the latitude band of Drake Passage  $(55^{\circ}-65^{\circ}S)$ . Drake Passage lies within the belt of mid-latitude westerlies. The flow in the surface Ekman layer is directed northward and is divergent (upwelling favorable) within the channel. A key dynamical factor in this problem is the lack of meridional barriers in the upper 1500 m of the Drake Passage channel. Without meridional barriers, there can be no net geostrophically balanced flow into the channel above 1500 m to balance the northward flow in the surface Ekman layer. This means that the winds, in driving surface waters northward out of the open channel, tend to draw up old deep water to the surface from depths near 1500 m.

The deep water upwelled to the surface and driven northward out of the Drake Passage channel is forced down into the thermocline on the north side of the ACC where the flow in the surface Ekman layer is convergent. Numerical experiments with ocean general circulation models (GCMs) show that much of the water forced down into the thermocline all around the circumpolar belt eventually makes its way into the Atlantic Ocean where it is converted into deep water in the northern North Atlantic. The action of the winds in the channel, in drawing up deep water from the ocean's interior, has been shown to actively enhance the formation of deep water in the North Atlantic.

The deep water drawn up to the surface by the winds in Drake Passage is quite cold. As this cold water comes into contact with the atmosphere and is carried northward, it takes up solar heat that otherwise would be available to warm the Southern Ocean and Antarctica. The Atlantic thermohaline circulation carries this southern heat across the equator into the high latitudes of the northern hemisphere where it is released to the atmosphere when new deep water is formed in the north. The thermohaline circulation thereby warms the North Atlantic at the expense of a colder Southern Ocean and colder Antarctica. Indeed, sea surface temperatures at 60°N in the North Atlantic are on average about 6°C warmer than sea surface temperatures at 60°S.

If the warming phase of the thermohaline circulation involved a downward mixing of heat through the thermocline in low and middle latitudes, as once thought, the thermohaline circulation would carry tropical heat poleward into high latitudes. The warming phase now seems to take place mainly in the far south where the warming is associated with an equatorward transport of heat. This means that the heat transport by the thermohaline circulation is opposed to the heat transport of the atmosphere in the southern hemisphere. The net effect is a weakening of the overall heat transport in the southern hemisphere and a strengthening of the heat transport in the northern hemisphere.

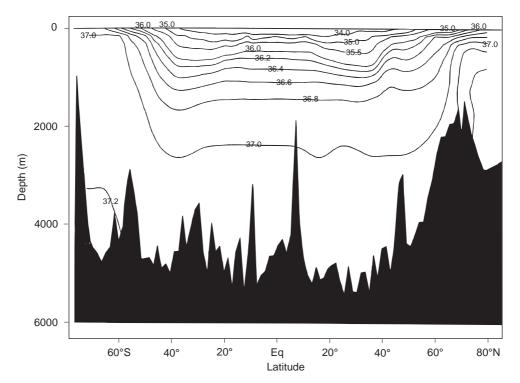
## General Theory for the Thermohaline Circulation

Figure 4 is a north-south section showing the distribution of density through the Atlantic Ocean. The main thermocline in this diagram lies close to the surface, between the 34.0 ( $\sim 20^{\circ}$ C) and 36.0 g kg<sup>-1</sup> ( $\sim 8^{\circ}$ C) isopycnals. The northward flow of the Atlantic thermohaline circulation takes place largely within this part of the density field. The northward flow in the far south starts off a bit denser and colder, as low as 36.6 g kg<sup>-1</sup>. The southward flow of NADW is located, for the most part, below the 37.0 isopycnal.

The isopycnals at the base of the thermocline in Figure 4 are basically flat north of 40°S, but rise up to the surface between 40°S and 60°S. The rise of these isopycnals in the south is a reflection of the Antarctic Circumpolar Current which flows to the east across the section, i.e. the north-south density gradient between  $40^{\circ}$  and  $60^{\circ}$ S is in thermal wind balance with an eastward flow that increases toward the surface. The relatively deep and flat position of the isopycnals at the base of the thermocline reflects, to a large extent, the mechanical work done by the winds that drive the ACC. The convergent surface flow generated by the winds pushes down relatively light water north of the ACC in relation to the cold, dense water being lifted up by the winds south of the ACC.

The position of the 36.0 and 36.4 g kg<sup>-1</sup> isopycnals at depths near 1000 m is important because it signals the presence of relatively warm, low-density water at depth. Water of this density is found adjacent to the sills in the north where new NADW spills into the deep North Atlantic. It is the contrast between the cold, dense water behind the sills and relatively warm water beyond the sills that provides the density gradient that drives the flow of dense water into the deep Atlantic. Numerical experiments carried out in ocean GCMs suggest that all the warm isopycnals in the lower thermocline would be squeezed up into the main thermocline if Drake Passage were to be closed up and the ACC eliminated.

Gnanadesikan has described a general theory for the thermohaline circulation which relates the thickness of the thermocline, as illustrated in Figure 4, with the intensity of the Atlantic thermohaline circulation. When deep-water formation occurs in the



**Figure 4** Density structure of the Atlantic thermocline. Seawater density is referenced to a depth of 2000 m and has been zonally averaged across the Atlantic basin (units  $g kg^{-1}$ ). Contours have been chosen to highlight the lower part of the thermocline. The zonally averaged topography fails to capture the height of the sills in the Greenland–Scotland Ridge (65°N) which are closer to 600 m.

North Atlantic it converts relatively light lowdensity water within the thermocline into new deep water. It thereby removes mass from the thermocline, allowing it to be squeezed upward. When water is upwelled from the deep ocean and pumped into the thermocline in the south it adds mass to the thermocline, causing it to thicken downward. In this way the thermocline thickness reflects a balance between the addition of mass to the thermocline via winds in the south, the addition of mass via upwelling from below (presumably minor), and the loss of mass by deep-water formation in the north. Gnanadesikan's theory also includes the potentially important effect of eddies in the ACC which tend to drain mass from the thermocline in opposition to the wind effect.

#### Instability of the Thermohaline Circulation

Cooling of the ocean in high latitudes makes polar surface waters denser in relation to warmer waters at lower latitudes. Thus cooling contributes to a stronger thermohaline circulation. The salinity section through the Atlantic Ocean in **Figure 1** gives a superficial impression that haline forces also make a positive contribution to the thermohaline circulation. This is actually not true. The cycling of fresh water between the ocean and atmosphere (the hydrological cycle) results in a net addition of fresh water to high latitudes which reduces the density of polar surface waters. Thus, the haline contribution to the thermohaline circulation is nearly always in opposition to the thermal forcing. The Earth's hydrological cycle is expected to become more vigorous in the future with global warming. This is expected to weaken the thermohaline circulation in a way which could be fairly abrupt and unpredictable.

North Atlantic Deep Water is salty because the water in the upper part of the thermohaline circulation flows through zones of intense evaporation in the tropics and subtropics. If the rate at which new deep water is forming is relatively high, as it seems to be at the present time, the sinking water removes much of the fresh water added in high latitudes and carries it into the interior. The added fresh water in this case dilutes the salty water being carried into the deep-water formation areas, but does not erase the effect of evaporation in low latitudes. Thus, NADW remains fairly salty and is able to export fresh water from the Atlantic basin. (The key factor here is that NADW at depth is actually a bit fresher than the water flowing northward.) If the rate of deep-water formation is relatively low, however, or the hydrological cycle is fairly strong, the export of fresh water via NADW is reduced and the fresh water added in high latitudes tends to accumulate. There seems to be a critical threshold of freshwater input for maintaining the Atlantic thermohaline circulation. If the freshwater input is close to the threshold, the overturning becomes unstable and may oscillate over time. If the freshwater input exceeds the threshold, the haline effect overwhelms the thermal effect and the thermohaline circulation stops dead.

Manabe and Stouffer have projected that a fourfold increase in atmospheric  $CO_2$  would increase the hydrological cycle sufficiently that the Atlantic thermohaline circulation might collapse. This would lead to a substantially deeper thermocline and a shift in the heat exchange between the hemispheres. It would also lead to a drastic reduction in the rate at which nutrients are supplied to the upper ocean biota and a reduction in the oxygen content of deep water.

#### See also

Antarctic Circumpolar Current. Conservative Elements. Ekman Transport and Pumping. Florida Current, Gulf Stream and Labrador Current. General Circulation Models. Heat Transport and Climate. North Sea Circulation.

#### **Further Reading**

- Broecker WS (1991) The Great Ocean Conveyor. Oceanography 4: 79-89.
- Cox M (1989) An idealized model of the world ocean. Part 1: The global scale water masses. *Journal of Physical Oceanography* 19: 1730–1752.
- Gnanadesikan A (1999) A simple predictive model for the structure of the oceanic pycnocline. *Science* 283: 2077–2079.

- Ledwell JR, Watson AJ and Law CS (1993) Evidence for slow mixing across the pycnocline from an open-ocean tracer-release experiment. *Nature* 364: 701–703.
- McCartney MS and Talley LD (1984) Warm-to-cold water conversion in the northern North Atlantic Ocean. Journal of Physical Oceanography 14: 922–935.
- Manabe S and Stouffer R (1993) Century-scale effects of increased atmospheric CO<sub>2</sub> on the ocean-atmosphere system. *Nature* 364: 215–218.
- Rahmstorf S (1995) Bifurcations of the Atlantic thermohaline circulation in response to changes in the hydrological cycle. *Nature* 378: 145–149.
- Rudels B, Jones EP, Anderson LG and Kattner G (1994) On the intermediate depth waters of the Arctic Ocean. In: *The Polar Oceans and their Role in Shaping the Global Environment, Geophysical Monograph 85*, pp. 33-46. Washington, DC: American Geophysical Union.
- Schmitz WJ (1995) On the interbasin-scale thermohaline circulation. *Reviews of Geophysics* 33: 151–173.
- Schmitz WJ and McCartney MS (1993) On the North Atlantic Circulation. *Reviews of Geophysics* 31: 29-49.
- Schmitz WJ and Richardson PL (1991) On the sources of the Florida Current. *Deep-Sea Research* 38 (supplement 1): S379–S409.
- Toggweiler JR and Samuels B (1995) Effect of Drake Passage on the global thermohaline circulation. *Deepsea Research* 42: 477–500.
- Toggweiler JR and Bjornsson H (2000) Drake Passage and paleoclimate. *Journal of Quaternary Science* 15: 319–328.
- Toggweiler JR and Samuels B (1998) On the ocean's large-scale circulation near the limit of no vertical mixing. *Journal of Physical Oceanography* 28: 1832–1852.
- Tziperman E (2000) Proximity of the present-day thermohaline circulation to an instability threshold. *Journal of Physical Oceanography* 30: 90–104.
- Warren BA (1981) Deep circulation of the World Ocean. In: Warren BA and Wunsch C (eds) Evolution of Physical Oceanography – Scientific Surveys in Honor of Henry Stommel, pp. 6–41. Cambridge, MA: MIT Press.

## TERNS

See LARIDAE, STERNIDAE AND RYNCHOPIDAE.

## **THREE-DIMENSIONAL (3D) TURBULENCE**

#### W. D. Smyth and J. N. Moum, Oregon State University, Corvallis, OR, USA

Copyright © 2001 Academic Press

doi:10.1006/rwos.2001.0134

#### Introduction

This article describes fluid turbulence with application to the Earth's oceans. We begin with the simple, classical picture of stationary, homogeneous,